We help you to understand your place and decode its potential.

#### We are always somewhere.

No matter how cosmopolitan or global we want to see ourselves, we cannot escape our locality. The places we have lived in stick with us. We are a geo-bound species.

#### Place gives us our perspective.

The better we understand where we are, the better we can tell where to go next. Knowing your place makes it possible to learn from the past and pursue new horizons.

#### We help you to understand your place and decode its potential.

From built environments, infrastructure and traffic to forests, knowledge empowers you to lead with confidence, create trust and make decisions based on what you think is of value.

We introduce groundbreaking solutions that redefine how cities and businesses manage their assets, infrastructure and data - ensuring they are at the forefront of sustainability and resilience.

**Know your place.** Sitowise Digital Solutions

### SITOWISE

## Insights into Sitowise Digital Solutions

Heikki Haasmaa, CEO Anna Wäck, EVP, Digital Solutions

4 DECEMBER 2024

### Sitowise is a Nordic expert in the built environment and forestry with strong focus on digitality



### We are involved in the key built environment and mobility projects of our time



SITOV/ISe

Sitowise has participated on the mentioned projects as a technical consultant or digital consultant/service provider.

4

### Megatrends fuel our growth,

and the combination technical consulting expertise and digital capabilities drives also the creation of new demand and markets











#### URBANISATION

MAINTENANCE BACKLOG OF THE BUILT ENVIRONMENT DIGITALISATION AND THE INCREASE OF THE AMOUNT OF DATA CLIMATE CHANGE, BIODIVERSITY

SECURITY



### **Sitowise Digital Solutions:** Nordic excellence in Geospatial intelligence...

#### **KEY CLIENT SEGMENTS**



**Built environment** 



Transport

Forestry



**Energy and industry** 

#### **OUR OFFERING**



Custom software





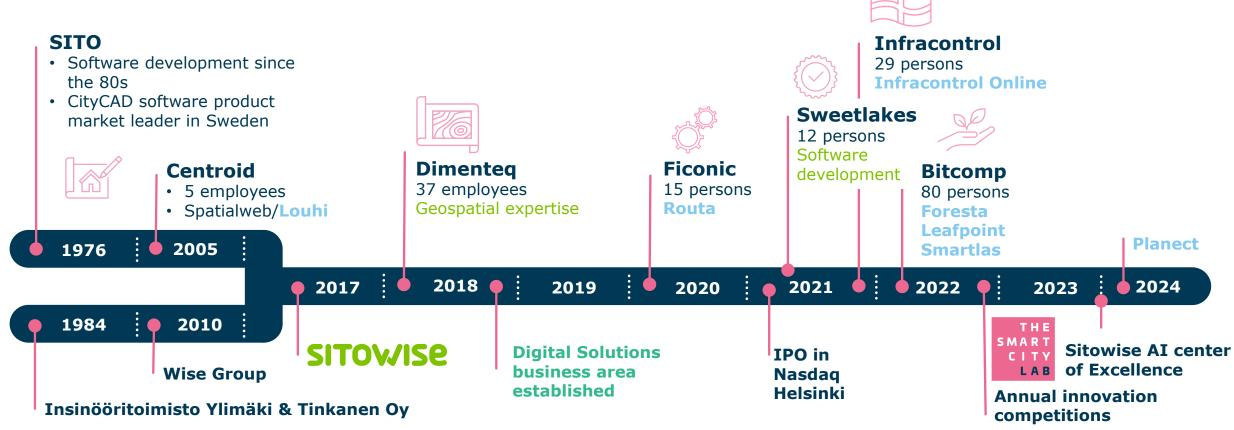
Management consulting



**Complementary service offering to Buildings,** Infrastructure and Sweden business areas



### ...built on over three decades digital expertise.



#### What do our origins tell about us?

Strong growth mindset

Project and product business have developed side by side, supporting each other A culture of agile development and adaptability

SITOWISE

**GROUP LEVEL** 

7

#### Global ∼7-10 Bn€

Europe ~2.5 Bn€

Nordic ∼700 M€

Finland & Sweden ~350 M€

#### Expected market growth 5-10% CAGR in 2024-2026

# GIS services & software market

#### Key trends supporting growth:

- Rapid accumulation of GIS data and need for solutions supporting data management and governance.
- Growing integration of GIS with IoT, smart cities, and asset management.
- Rising interest in open-source GIS solutions for their flexibility and costeffectiveness.
- Increasing demand for off-the-shelf product solutions.

Today, Sitowise has an estimated 10% market share in Finland & Sweden in GIS services and software market.

Data source: Sitowise Management estimates

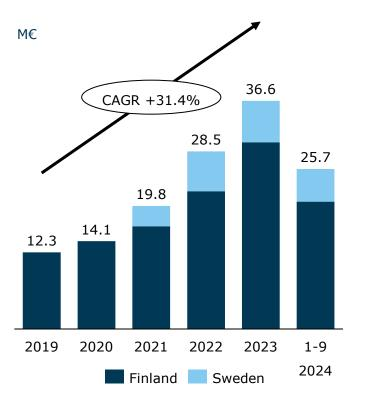
### **Competitive landscape overview**

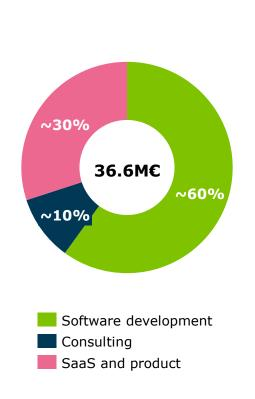
	A) Traditional competition	B Pure IT players	C GIS consultants	D SaaS companies	
Competing Design & Engineer companies have traditionally focused on productized solutions and internal efficiency		Pure IT players can also act as Sitowise's partners in bigger client projects.	Mainly specialized smaller players operating regionally and joining forces for larger tenders	Includes both global companies providing wide range of software solutions for GIS, design, construction and operating as well as smaller niche players	
Examples	SWECO AFRY	SIILI. VINCIT CGI. II solita	NODEON COY arbonaut	GlobalNicheImage: Strict Stri	

 $\sim$ 100 relevant players mapped in digital solution field across the value chain

# A solid track record of profitable growth

#### Organic growth and M&As driving net sales





**Diversified offering with** 

SaaS driving growth

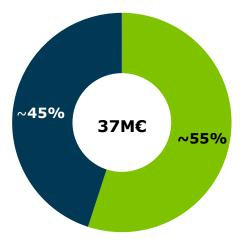
#### **Highlights:**


- 6 successful acquisitions in 2019-2023.
- Clear profitability turnaround in 2023 with current profitability above Group target margin of >12% adj. EBITA.
- Long client contracts with stable revenue and profitability.
- Benefits from business model in the challenging market:
  - Product business close to 1/3 of the business.
  - ARR (Annual Recurring Revenue) increasing at double-digit speed.

10 Net sales comparability between 2022-2023 and 2024 affected by a change in the reinvoicing of certain subcontracted work that was included in 2022-2023 figures but not in 2024 ( $0.6M \in$  in 2022 and  $0.8 M \in$  in 2023).

## Strong client relations support further growth and innovation

#### **Balanced and loyal** client base





**Client segments** 

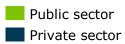


Forest

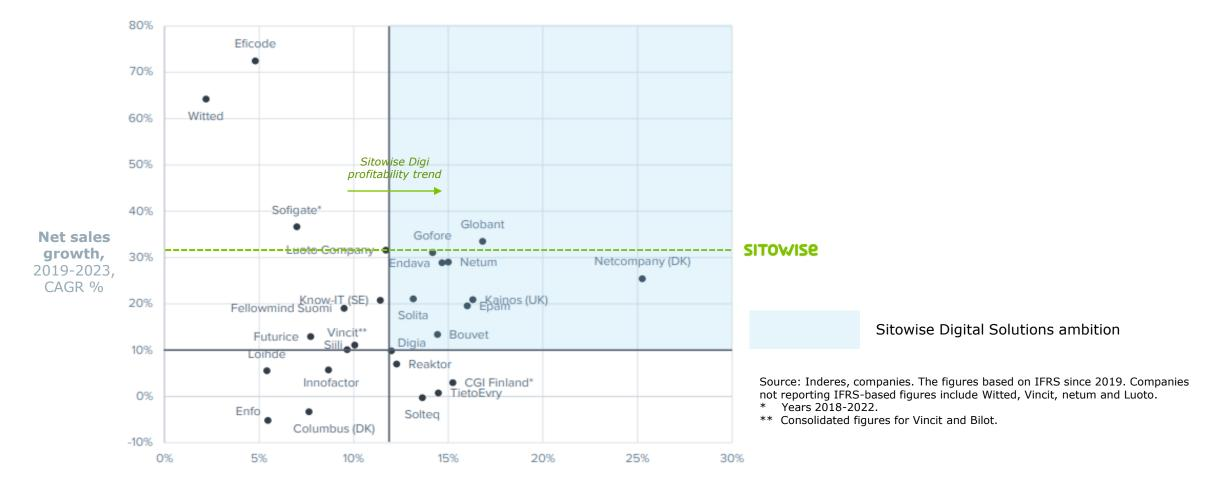
Energy and industry

#### **Highlights:**

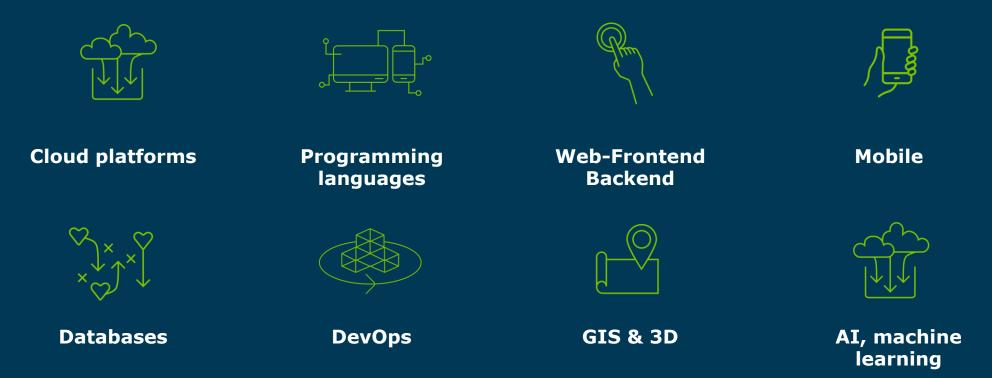
- Loyal customer base, with 99% customer retention rate for product portfolio.
- NPS 32.
- Strengthening emerging client segments.
- Strategic partnerships.
- Cross-selling with other Sitowise business areas.



# We target top-tier performance among relevant IT sector peers



# Flexible solutions tailored to client needs with wide independent technology stack



### **Custom software development: ~60% of digi revenues**

**Custom software lifecycle projects:** 

- Design and develop IT customized IT systems, typically with a geospatial flavor
- Project phase followed by further development and maintenance
- Several years, 5-15 FTE, 1M-5M€, mostly public sector

Continuous development & maintenance

- Service for smaller customers' tailored software
- Moving to more productized offering
- Contract value 20k-500k€. Private sector, energy



FINNISH TRANSPORT INFRASTRUCTURE AGENCY: KEY IT PROJECTS

GIS Services Operation | RAIDe project for railway data | Suomen Väylät map service| Road information systems | Velho road information system | Pooki and Haavi for Waterways Management



**METSÄÄN.FI** 

Finnish Forest Centre's renewed online service for forest owners. Approximately 100 000 users.



FINNISH BUILT ENVIRONMENT INFORMATION SYSTEM (RYHTI)

New national home for land use and building information. Sitowise & Solita joint team.

# Consulting: ~10% of digi revenues

## Strategic support for customers in navigating impacts of megatrends:

- Data management, and extracting value from AI and location intelligence
- Digitalizing landscape of connected and resilient cities
- Digitalization of transport and logistics
- Sustainable energy transition
- Strategic business and concept design

#### CASE EXAMPLE: A DIGITAL TWIN FOR POLICE TRAINING AND SIMULATION PURPOSES

Sitowise offers game engine-based digital twin technology for urban planning, used for example in a Police University College project in Tampere for police training. The digital twin replicates training scenarios with visual support, utilizing data from drone photography and 3D modeling.



# **Product business:** ~30% of Digi revenues

Product offering with high revenue potential and profitability

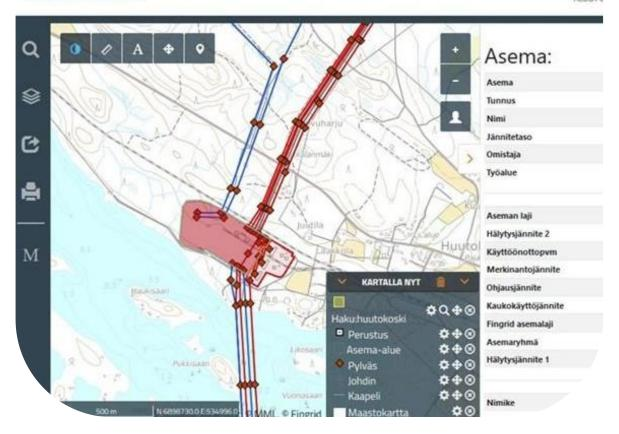
- Products with a strong business case, good profitability and proven customer benefits
- Products complement each other, bringing comprehensive value to customers
- Significant revenue also from product-related software development sales, consulting and customer funded development

## louhi. routa. planect. infracontrol online. smartlas. foresta. CLEAFPOINT

## CASE EXAMPLE: LOUHI FOR FINGRID, FINLAND'S TRANSMISSION SYSTEM OPERATOR

Sitowise has developed the Verkkokartta map solution, operating with the Sitowise Louhi GIS platform.

#### FINGRID Verkkokartta



TIFDOT.

## **Product portfolio overview**

PRODUCT	Addressable market coverage	Life cycle stage
	Full coverage	Maturity
louhi.	Established	Growth
infracontrol online	Established	Growth
foresta.	Established	Mature
smartlas.	Market creation	Growth
routa.	Established	Growth
planect.	First movers	Introduction/ Growth

#### **Product portfolio highlights**

- ✓ ARR 7.4M€ (as per 1 Jan 2024)
- Expected ARR growth high double digit (in 2025)
- ✓ Retention rate 99%
- Share of client funded investments typically 20%\*

## louhi.

## Putting your relevant information on the map

Louhi is an advanced geospatial solution that offers fast and flexible ways to make all geographically linked information easy to find, understand and communicate

- Decision-making platform for operations
- User-Centric and accessible
- Collaborative ecosystem
- Integrative data hub
- Situational awareness

#### **Key customers**

- Municipalities and cities, ~45% share of market
- Industrial sites, doubling current users during '24
- Energy sector

#### **Future directions**

- Strong momentum in all current customer groups
- New add-on features for specific segments
- Cloud transition for platform scalability and new EU regulation provide significant opportunities also abroad



## infracontrol online.

## Makes city's infra maintenance easier and faster

Infracontrol Online is a smart city platform cloud service that combines IoT data, citizen feedback and infrastructure management and reporting into a single entity

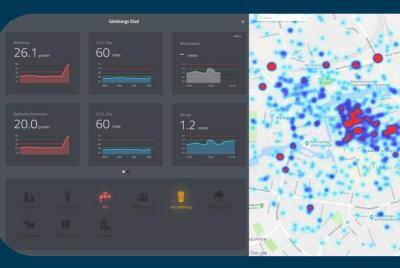
- Measurements of infrastructure and its use and condition
- ✓ System alarms
- Resident feedback and customer service
- Maintenance supervision and contracting

#### **Key customers**

 Municipalities and cities, 50% share of market

#### **Future directions**

- Further product development, new IoT modules
- Growth and upselling in Sweden & market expansion in Portugal
- International market screening





## foresta.

#### **Forest system for experts**

Foresta is a system for professional forestry and the management of forest resources for companies and organizations of various sizes

- Keep forest data up-to-date
- Plan operations and harvests
- ✓ Valuate forest assets
- Manage customers and sales

#### **Key customers**

- Forest companies
- Municipalities
- Large forest owners
- Overall, 160 customer organizations, >50% share of market

#### **Future directions**

- Mature product in upkeeping phase and technology upgrades
- Market exploration outside Finland



## smartlas.

#### Map data services

Smartlas offers collection of open maps and AI-based smart maps for more sustainable land use planning, forest management, decision making and reporting.

- Access to public GIS data
- AI-based map data for smart decision making
- Accurate information for risk management & climate reporting
- Optimized forest planning and land-use

#### **Key customers**

- Municipalities and cities
- Forest organizations
- Energy sector
- Open GIS data provided to 90% of private forest owners and 45% of municipalities

#### **Future directions**

Further product development focused on AI based man

- Further product development focused on AI-based map offering
- Accelerate sales of smart map offering in home markets
- International market screening with expansion abroad in 2-3 years, incl. partnerships



SITOWISe

## routa.

## The power tool for infrastructure maintenance

Routa is a tool for planning, executing, tracking and reporting for road and other infrastructure maintenance work

- Work and vehicle tracking
- Contract and work management
- Cost reporting
- Location based work and production management & execution

#### **Key customers**

- Used in over 40 municipalities
- Infrastructure maintenance companies, major customers added within 12 months
- Government roads
- Forestry companies

#### **Future directions**

- Opportunities in Finland, expansion to new client phase
- Initiating market exploration in Sweden and Baltics



## planect.

## Climate impact assessments with ease and accuracy

Planect connects GIS data with planning information to produce accurate and lightning-fast climate impact assessments as well as provides data on average emissions

✓ Site preparation

#### Transportation

- ✓ Infrastructure
- Buildings

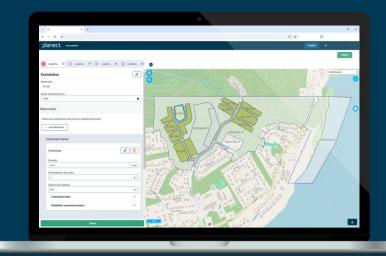
- Energy use
- ✓ Carbon sinks

#### **Key customers**

- Municipalities and cities
- 16 customers after launch in 2024

#### **Future directions**

- Several add-on features / new module opportunities identified
- Cross-sales within Sitowise
- Growth in Finland, expansion abroad in 2-3 years time



# Strong R&D pipeline to drive further growth for digital business

Examples of some ongoing initiatives



#### > SMART HARVESTING

Our strategic partnership with **Ponsse** explores the potential of AI in smarter planning and optimization of loggings.



#### **>** FOREST FIRE RISKS

In **Smartlas,** we have developed and piloting a new AI service to identify areas affected by risk of forest fires.



#### > ASSET MANAGEMENT

Prioritized new concepts validated with customers and in development:

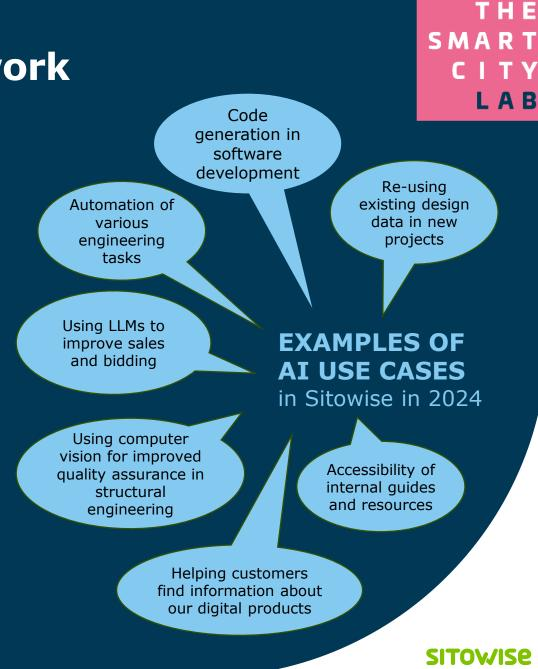
- Data-driven landmass management
- Climate risk and biodiversity mapping
- Data services for improving energy efficiency of buildings
- IOT-based quality assurance of buildings



### **Incorporating AI in our daily work**

#### WHAT HAVE WE DONE THIS YEAR?

- Established our AI Center of Excellence
- Developed ChatGPT-like internal AI service Saga AI and deployed it across the group
- Assessed our **AI maturity level** and identified strategic initiatives to reach the next level
- Identified 16 high-impact AI use cases
- Produced **11 Proof of Concepts** validating the identified benefits in the use cases
- Solutions for 4 use cases deployed into use



### **Digital Solutions future ambitions:**



A leading service provider and partner in geospatial software projects in our home markets

Significant growth through products and recurring revenue

Double the business by 2030



### Growth sources and strategic expansion

#### Home markets: Growth via existing client segments

• Strong momentum and opportunity to capture more market share in Finland.

#### Home markets: Commercial packaging

- Offering existing solutions to new client groups.
- Cross selling with other Sitowise services.

#### Geographical expansion

 Extending reach from Nordics to new European markets, with initiatives like direct sales and go-to-market partnerships.

#### Market tailwinds

 Increased demand for GIS solutions and data management, relevant product markets growing faster than IT services market on average. Internationalization via Sweden, Baltics and Iberic

## **Digital Solutions short term-growth drivers**



Custom software development





- Back to organic growth track enabled by commercial excellence and boosting delivery with AI
- Expected market growth approx. 3-5% p.a.
- Accelerate sales growth of current products and create the conditions for geographical expansion
- Expected market growth approx. 15% p.a.

 Improve utilization rate and project profitability, and spearhead business to other service areas

• Expected market growth approx. 5% p.a.



Developing our culture based on employee engagement and growth mindset

## We aim to double Digital Solutions business by 2030

#### Our mid- and long-term growth roadmap

Global → 2030

Scaling product business internationally in long-term Europe

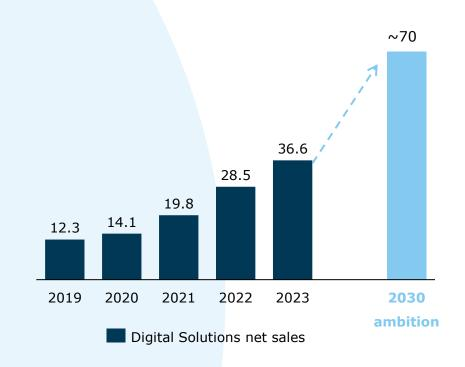
**2026** →

Nordics 2025→ Market studies and screening with selected new market entries in short to mid-term

Finland & Sweden 2025

Home market focus in short-term

We target significant growth through products and growth in line with markets in project business and consulting



# Digital Solutions growth will help driving profitable growth in changing market in the whole Group

		Share of net sales	Market outlook	Current profitability
R S	Infra	37%	Stable	Above target
	Buildings	29%	Weak	Negative
	Digital Solutions	16%	Stable (improving)	Above target
E.S	Sweden	18%	Weak (improving)	Negative
	Timeframe:	Q3 2024	Next 12 months (as per 7 Nov 2024)	Q3 2024
	Definitions:	Percentage of consolidated net sales	Strong / Stable / Weak	<u>Adj. EBITA-% /</u> Above: >12%; In line: 10-12%; Below: 5-10%; Clearly below: 0-5%; Negative <09

### Summary

#### Over 30 years experience from digital business


- Strong culture with a digital flavor
- Geospatial excellence and strong industry knowledge

#### Competitive business model

- Existing product/SaaS business with double digit growth track
- Ability to create new markets and high ambition to scale the product business abroad
- Synergies with other Sitowise business areas

Aim to double Digital Solutions business by 2030





### SITOWISE

## Thank you!

QUESTIONS? Please contact ir@sitowise.com

.